

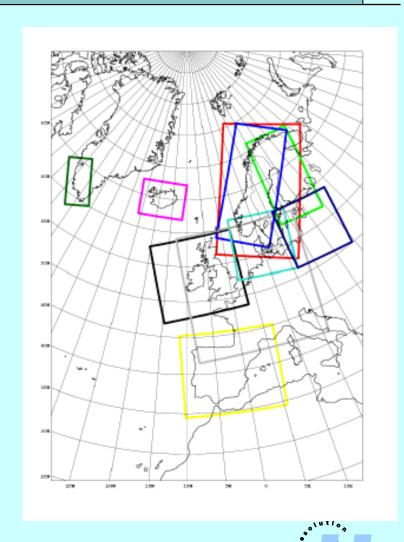
HIRLAM Flashbacks of the past year

Jeanette Onvlee EWGLAM meeting, 30/9/2013

Organizational aspects

- ✓ Members: unchanged since last year (Dk, Es, Fi, Fr (coop), Ic, Ir, Li, NI, No, Sp, Sw)
- ✓ No changes in project leaders:
 Ulf Andrae, Jelena Bojarova,
 Inger-Lise Frogner, Mariano Hortal,
 Laura Rontu, Xiaohua Yang

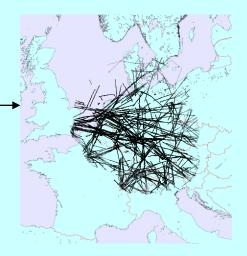
with ALADIN: considering further steps in cooperation (system, organizational, data policy)



Upper air data assimilation

<u>Challenge:</u> How to make the best use of high-res observations in a mesoscale analysis system?

- ✓ Introduce new high-resolution obs types or better handle existing ones (BC, QC, thinning,...):
 - Radar: introducing multi-country data locally
 - GNSS data: bias correction and quality control
 - Mode-S: NRT provision of EuroControl data (mode-s.knmi.nl)
 - cloud-affected radiances: IASI, SEVIRI
 - cloud initialization with MSG data: under testing
- ✓ Development of more flow-dependent algorithms:
 4DEnsVAR framework
- ✓ Rapid update cycling setups
 - 1h, 3h cycling experiments: faster has added value



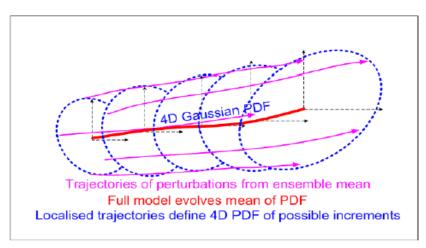
New flow-dependent assimilation techniques


Required to more effectively draw information from observations

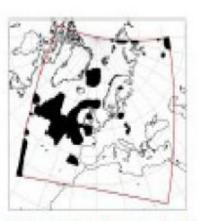
Combining traditional 3/4D
variational assimilation with
ensemble techniques:
4DEnsVar (set up and tested
in Hirlam, to be developed for
Harmonie in OOPs)

Developing field alignment/image warping techniques to correct for displacement errors

4DEnsVar



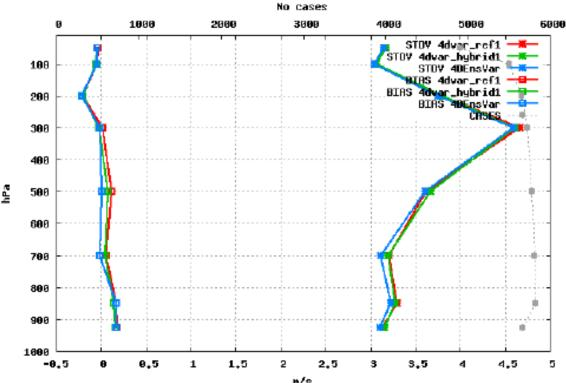




Pseudo observations

Verification of wind speed profiles against EWGLAM radiosonde stations; average over +12h, +24h, +36h and +48h ----- 4D-Var, ----- 4D-Var Hybrid, -----4DEnsVar

41 stations Selection; EMGLAH Mind speed Period; 20080117-20080228 Statistics at 12 UTC At {00,12} + 12 24 36 48



Comment: 4DEnsVar outperforms 4D-Var and 4D-Var hybrid in the troposphere

Forecast model

Upper air:

- ✓ Dynamics: ALADIN NH VFE formulation stable
- ✓ Studies to assess/improve:
 - stable BL behaviour
 - fog over sea
 - behaviour of ice and mixed-phase clouds
- ✓ Radiation intercomparison study

Surface:

- ✓ Snow and lake data assimilation
- ✓ Validation/implementation Multiple Energy Budget scheme, prognostic sea ice

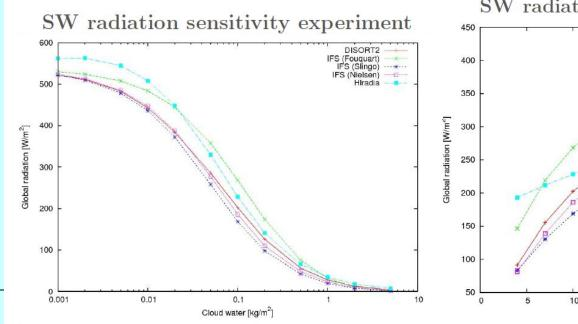
Radiation intercomparison

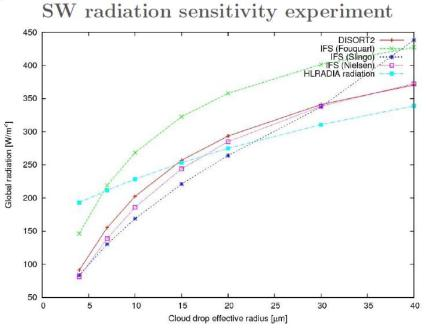
Parametrization of cloud particle r_e => parametrization of optical properties (extinction coefficient, single scattering albedo, asymmetry factor g) => radiative transfer model => SW, LW fluxes

Indication for RCM community: esp. mixed clouds too transparent

Cloud optical properties parametrization tested against Mie-Debye calculations, radiative transfer models tested against DISORT 30-stream model =>

- Proposed alternative optical properties parametrization by Nielsen





Towards higher model resolutions

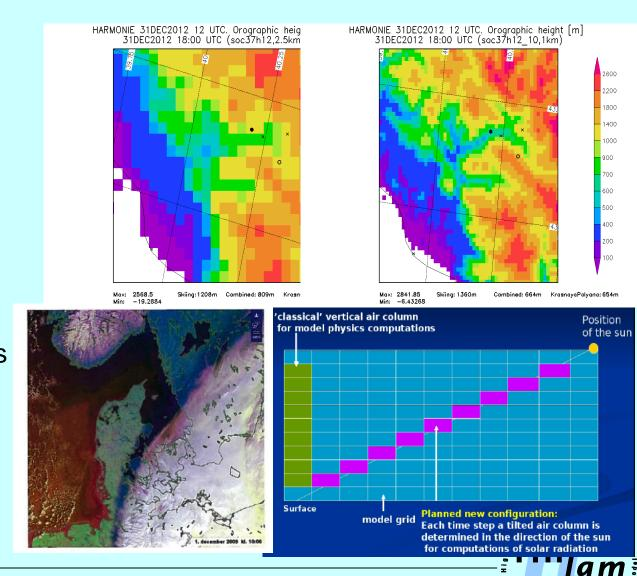
MeteoFrance: 1.3km resolution next year

Hirlam: experiments at 0.5-1km resolution

Assessing higherresolution orography and physiographic data

Need for different physics param's (shallow convection, 3D radiation, ...?) ??

SRNWP good forum to discuss relevant experimentation?



Probabilistic forecasting: Studies to establish GLAMEPS-v2

Experiments:

- Include perturbations based on Hirlam CAPE SVs small improvement
- Include perturbations based on Hirlam ETKF ongoing
- Decrease/eliminate number of EC EPS members, increase the number of ALADIN members ongoing, roughly compensate each other
- Use lagged setup to increase nr of runs per day to 4 started
- Increase horizontal resolution to ~8km to start soon

Probabilistic forecasting: HarmonEPS

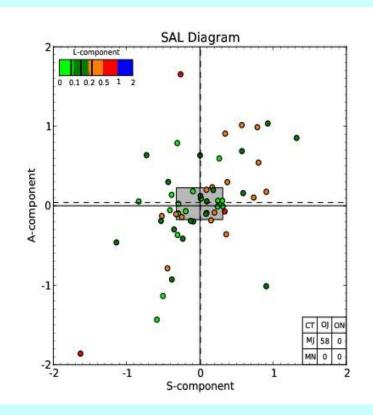
- ✓ Setup: Harmonie Cy37 at 2.5km, 20+2 members with AROME/ALARO physics, surface ass. Run for 06, 18h UTC, up to +36h. Control run: full 6h cycling
- ✓ First tests: downscaling with different nesting strategies: Single nesting within EC EPS 16km, EC EPS 32km Double nesting within EC EPS 32km, GLAMEPS
- ✓ Extensions:
 - upper air assimilation for all members
 - forecast model perturbations: SPPT and cellular automata, parameter perturbations
 - surface (analysis) perturbations
 - initial perturbations from ensemble assimilation
- ✓ Sensitivity experiments to be done (resolution ensemble vs deterministic, domain, ens size, different phys/ass approaches)

Quality assessment and monitoring

Harmonie domains not overlapping, different weather regimes => Jointly assess model quality over all domains

Automated monitoring system on hirlam.org (incl Hirlam, Harmonie, Glameps, data usage): routine verification against in-situ observations

New joint Hi-Al tools for spatial and probabilistic verification: HARP(still being extended)



System aspects

- ✓ Reference Harmonie system: run operationally at one or more Hirlam services, rotating responsibility per cycle
- ✓ Code performance: greater transparency and speed. OOPS and COPE redesign, cleanup of other parts of code tbd.
- ✓ Steps towards convergence with Aladin on system tools and way of working
- Chemistry community experimenting with offline coupling to Harmonie. Ambitions to develop in-line coupled system on basis of Enviro-Hirlam experience