

35th EWGLAM&20th SRNWP Meetings - Antalya, 30th September to 3rd October, 2013

#### LAM ACTIVITIES IN ROMANIA

Mirela Pietriși National Meteorological Administration, Bucharest, ROMANIA mirela.niculae@meteoromania.ro



ALADIN/ALARO applications D. BANCIU, S. TASCU, M. PIETRISI, A. CRACIUN

### ALADIN/ALARO Operational Suite

#### ALARO model: cy36t1-op.1

#### > Characteristics

- □ semi-implicit semi-Lagrangian two-time-level scheme
- projection: Lambert Projection linear grid
- □ physical parametrizations : standard ALARO-0 set up
  - prognostic variables for water species
  - pseudo prognostic TKE scheme
  - radiation: NER for thermal band
  - surface ISBA scheme
  - 3MT frame for moist processes
- □ **LBC** from ARPEGE, 3h frequency;
- □ 49 vertical levels.
- □ 4 runs/day, no data assimilation;

#### > Post-processing and visualization

- $\Box$  inline FPOS on a geographical regular grid (0.1 x0.125) and offline model grid;
- □ in model grid, hourly up to 54h, every 3 hrs afterwards; grib format;
- □ graphics based on Magics for ALARO intranet web site;
- specialized forecasts for different customers.

#### ALARO - ROMANIA



COSMO applications *R. DUMITRACHE, C. BARBU, A. IRIZA, B. MACO* 



**COSMO-RO Operational Suite** 

#### COSMO-Ro7

- IC & LBC: GME 00, every 3h;
- Nudging data Assimilation for SYNOP, TEMP, PILOT (netcdf format);
- Forecast range: 78h (00 and 12 UTC) and 48h (06 and 18 UTC);
- Operational suite for 4 runs/day

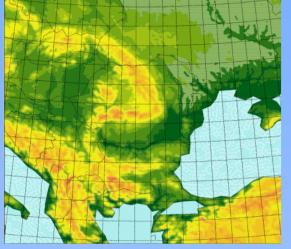
#### **Physical parameterizations:**

#### Clouds and precipitation

- Grid-scale: 2-ice category scheme, prognostic;
- Convection scheme: Tiedtke;
- Grid-scale and convective clouds, total cloud cover;
- Radiation
- Turbulent fluxes
- Soil processes

#### COSMO-Ro2.8

- >  $\Delta x$ = 2.8km ; 361 x 291 grid points, 50 levels,  $\Delta t$ =25s;
- IC & LBC: COSMO-Ro7, every hour;
- Nudging data Assimilation for SYNOP, TEMP, PILOT (netcdf format) and radar data (grib1 format);
- Forecast range: 30h;
- Operational suite for 4 runs/day



 $\Delta x = 6.5 \text{ km}, \Delta t = 240 \text{ s}$ 240 x 240 grid points  $\Delta x = 11.5 \text{ km}, \Delta t = 450 \text{ s}$ 

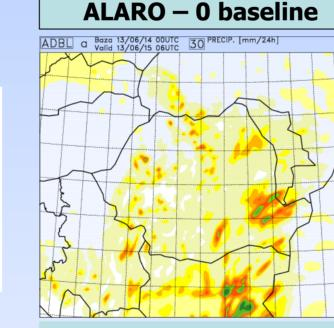
 $\Delta x = 11.5$  km,  $\Delta t = 450$  s 240 x 192 grid points Input for marine applications

#### **FUTURE OPERATIONAL CONFIGURATION**

**ALARO-0 baseline:** including last developments from 2012, concerning thermodynamics adjustment (dependency of critical relative humidity on the model resolution for Xu - Randall adjustment), microphysics (sedimentation of cloud water and ice) moist deep convection (modulation of the entrainment rate by the vertical integral of relative humidity, adaptive detrainment, mixed type of closure)

# <section-header><section-header><section-header>

## Observed precipitation



 $\Delta x = 6.5$  km,  $\Delta t = 240$  s L60, vertical finite element

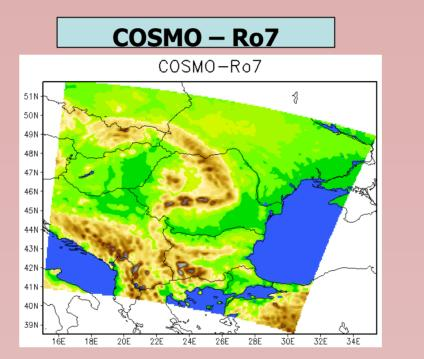
#### Double suite, July 2013 – Verification (O. Diaconu, M. Neacșu) 24h cumulated precipitation: 0.11 – 2.0 mm

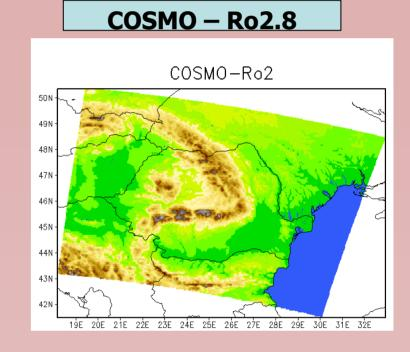
Equitable Threat Score

Heidke Skill Score

Fraction correct - PC

#### **Operational domain and products**





➤ T<sub>2m</sub>; V<sub>10m</sub>; MSLP;

- > total, convective, grid scale precipitation;
- > geopotential 850, 700, 500 hPa;
- cloudiness;
- > meteograms;
- SkewT diagrams, etc.

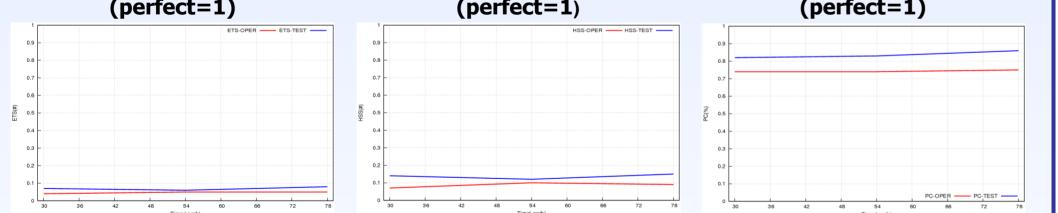
#### **Research – development activities**

- Implementation and testing of the last version of the COSMO model;
- Testing and running the COSMO model with GRIB2 GME data;
- Implementing the continuous data assimilation suite for COSMO-Ro7 and COSMO-Ro2;
- Depending on the NMA computing resources: operational use of *COSMO-ART* model and implementation of the *COSMO CLM*

#### **Developments in the frame of COSMO consortium**

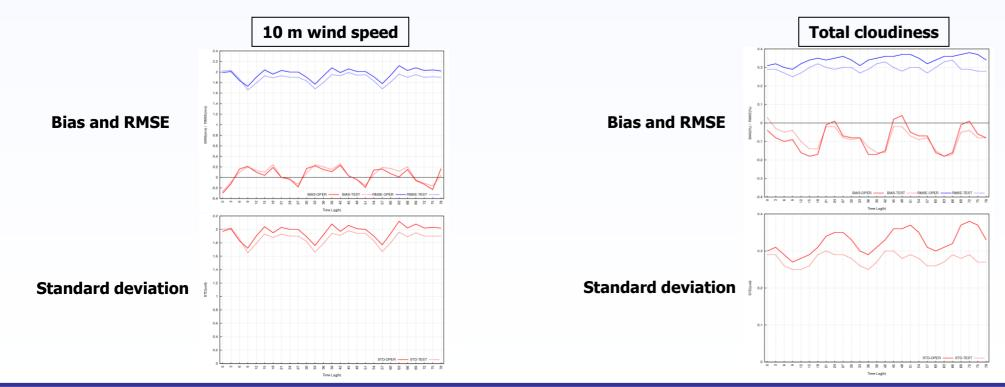
- Further participation in the *KENDA* priority project (delivery of ensemble–related diagnostic tools);
- Coordinating the NWP Meteorological Test Suite PT;
- Further participation on priority project VERSUS 2;

#### Case of 14 June 2013



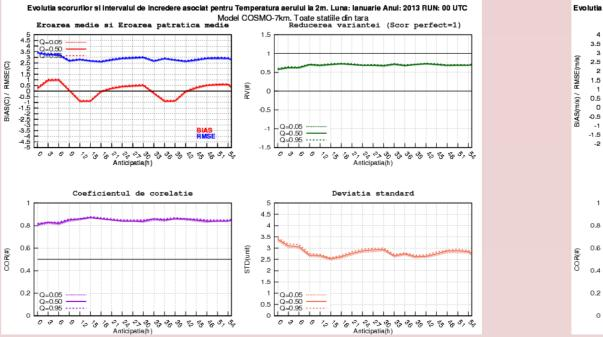
#### **Globally better forecast**

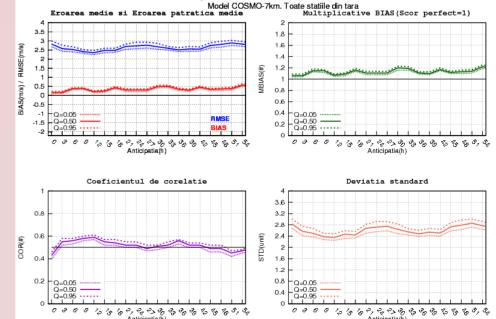
- the fraction of correct forecasted events is higher for <u>all precipitation classes</u>
- the very light [0.1 2 mm/12/24h] unrealistic precipitation is reduced
- the more intense precipitation [10.1 200 mm/12h] scores are better for the first day (06 -18 UTC)



 Evaluation of the possibilities to get involved in the implementation of the FUZZY toolbox in the VERSUS package

#### VERIFICATION RESULTS - COSMO-RO7 (O. Diaconu, M. Neacșu)





at pentru Viteza vantului la 10m. Luna: Ianuarie Anul: 2013 RUN: 00 UT:

Monthly skill scores for the entire Country; left – Temperature 2m; right – 10m Wind