Limited Area Modeling in Slovenia - 2015

Neva Pristov, Benedikt Strajnar, Jure Cedilnik, Jure Jerman, Maja Jeromel - Slovenian Environment Agency Peter Smerkol, Matjaž Ličer, Anja Fettich - Marine Biology Station, National Institute of Biology, Slovenia

HPC system

Technical characteristics (SGI ICE X):

- 62 compute nodes installed in two racks, every compute node has 32 GB of memory and 2 eight core Sandy Bridge processors(E5-2670 @ 2.6 GHz) (992 cores),
- two Infiniband FDR networks,
- 150 TB of disk space (HA NFS).

Software:

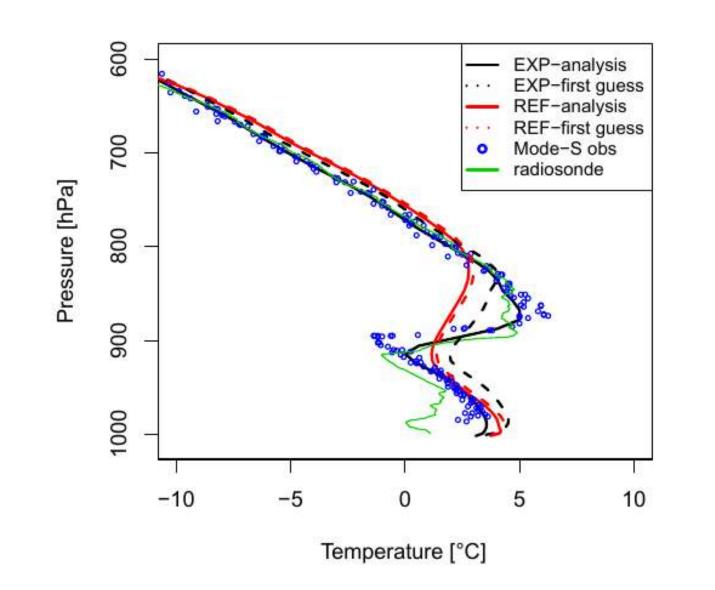
- OS: SGI ProPack on top of Suse Entreprise Server,
- Intel Fortran compiler, SGI mpt,
- Altair PBS job queueing system,
- TotalView debugger.



Usage of Mode-S MRAR observations in Central Europe

Mode-S MRAR are aircraft-derived observations:

- a promising source of upper-air temperature and wind information from some aircraft, quality is similar to AMDAR,
- data from two air-traffic control radars in Slovenia are already assimilated in ALADIN-Slovenia,
- positive impact on short-range forecasts shown for periods and cases,
- recently extended to Czech Republic (3 radars) and experimental in Austria (1 radar).



Vertical temperature profile for 11 December 2013 21 UTC. Analysis is improved due to Mode-S.

Operational suite

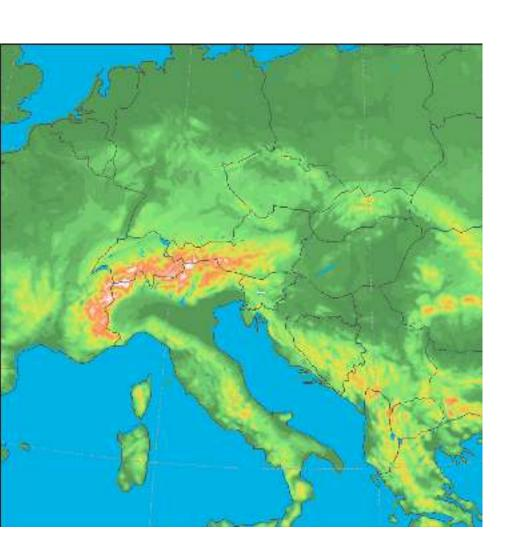
Model characteristics:

- CY38T1, ALARO-0 baseline,
- 4.4 km horizontal grid spacing, 87 model levels,
- linear spectral elliptic truncation,
- Lambert projection,
- 421x421 points, (with extension zone 432x432), E215x215,
- 180 s time-step,
- four production runs per day: 00, 06, 12, 18, forecast up to 72 hours, additionally four runs 03, 09, 15, 21 up to 36 hours,
- coupling at every 3 hours, LBC from ECMWF Boundary Conditions Optional project (time lagged coupling).

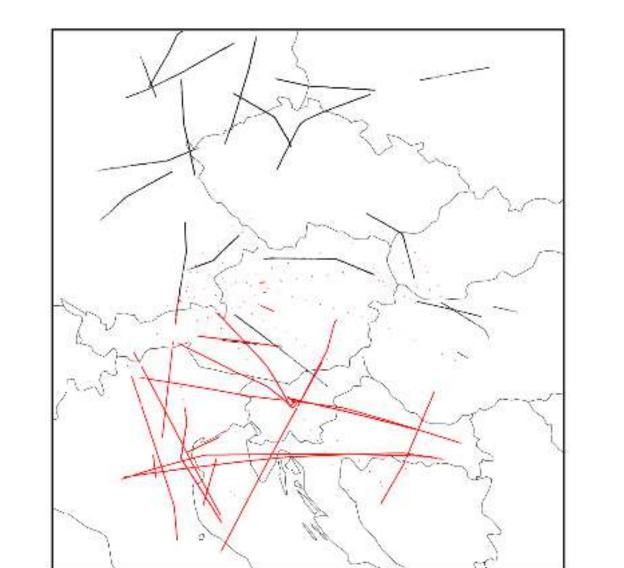
Assimilation cycle:

- 3-hourly 3D-Var assimilation cycle (RUC),
- B-matrix sampled from downscaled ECMWF ensemble members,
- CANARI surface analysis using surface observations (T and RH at 2 m),
- coupling frequency 1 hour,
- space consistent coupling, no digital filter initialization,
- observations: OPLACE data and local observations (SYNOP, Mode-S MRAR).

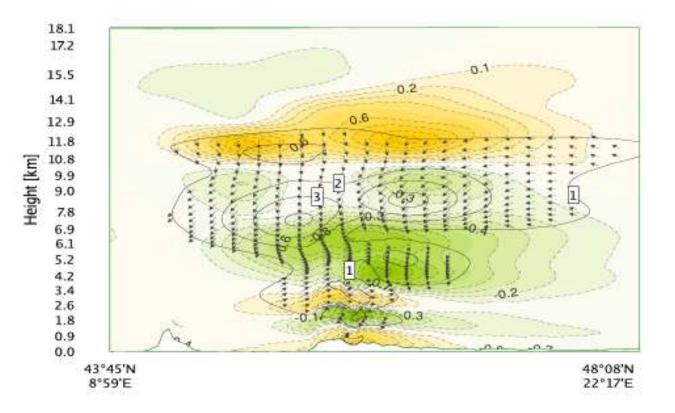
Two-way atmosphere-ocean coupling



ALADIN-Slovenia model domain.



Mode-S observations in Central Europe over 15 min time interval (6 radars).



Cross-section of analysis increment of temperature (colors) and wind (arrows ans isolines) from Bay of Genoa to eastern Hungary using Mode-S data for 21 June 2013 18 UTC. Approximately 300 wind and temperature observations are assimilated.

LandSAF snow cover assimilation

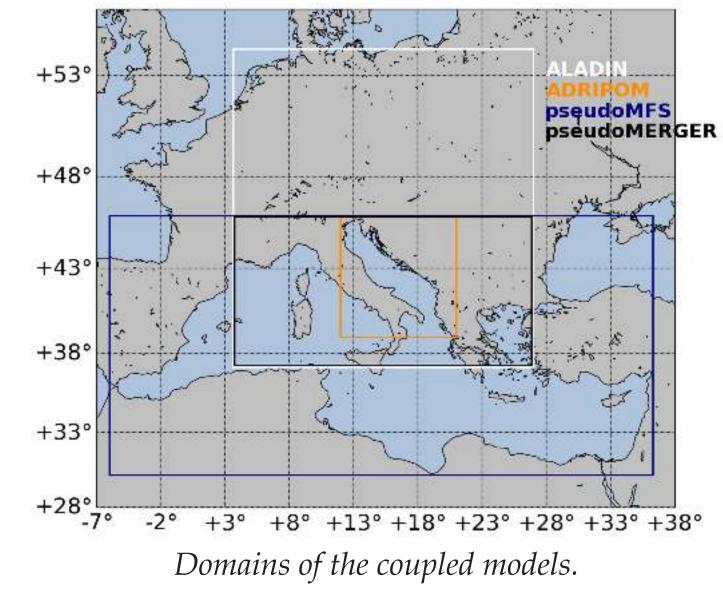
An experimental assimilation of LandSAF snow cover has the following characteristics:

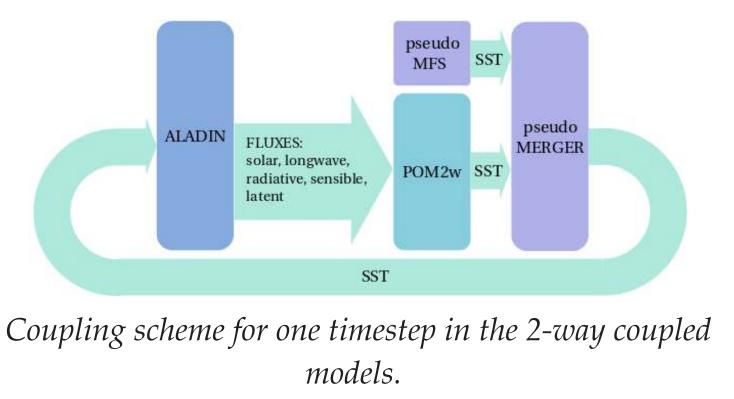
• a simple snow cover assimilation is used to modify snow cover extent after the last stage of RUC 3D-Var,

A coupled atmosphere-ocean modeling system is being developed:

- coupling of ALADIN at 4.4 km with ADRIPOM (Princeton Ocean Model for Adriatic Sea) at 3.6 km using OASIS3-MCT coupler,
- real time two-way coupling for the Adriatic Sea region, quantities are exchanged every model time step (see figure),
- daily initial and boundary conditions for ADRIPOM are obtained from MyOcean MFS model,
- ADRIPOM model results: heat fluxes in coupled scheme are smaller (see figure), resulting in smaller bias in sea temperature (see figure),
- ALADIN model results are being validated: validation is focusing mainly on convection triggering, coastal winds and precipitation.

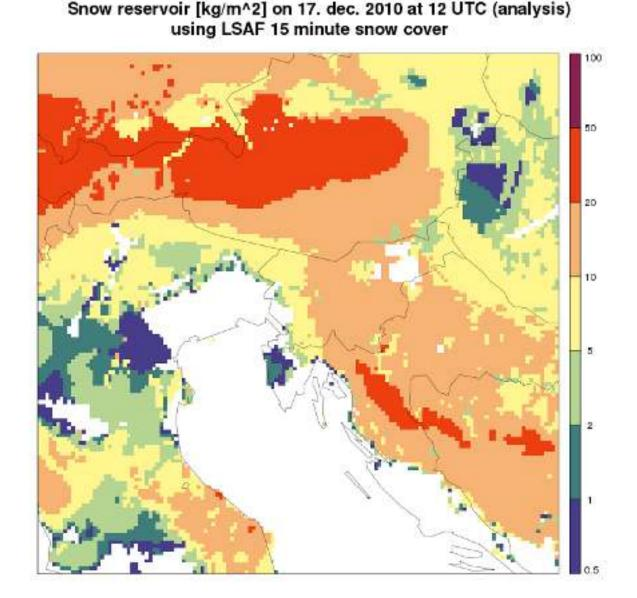
Further plan is to add the ECMWF wave model (WAM) at 1.5 km for a 3-way coupled system.



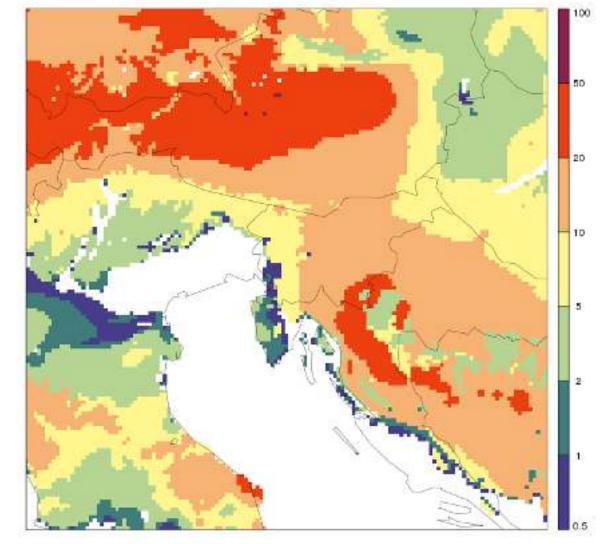


120

- snow is either removed or added (10 kg/m2) depending on value of the satellite product,
- input data is 15 minute LSAF snow cover not the standard daily product which is unusable for NWP due to 1 day collection window,
- results show large differences in snow accumulations and extent compared to simple cycling of snow (ref.),
- little impact on objective scores, on average, but in some locations it can be quite significant.




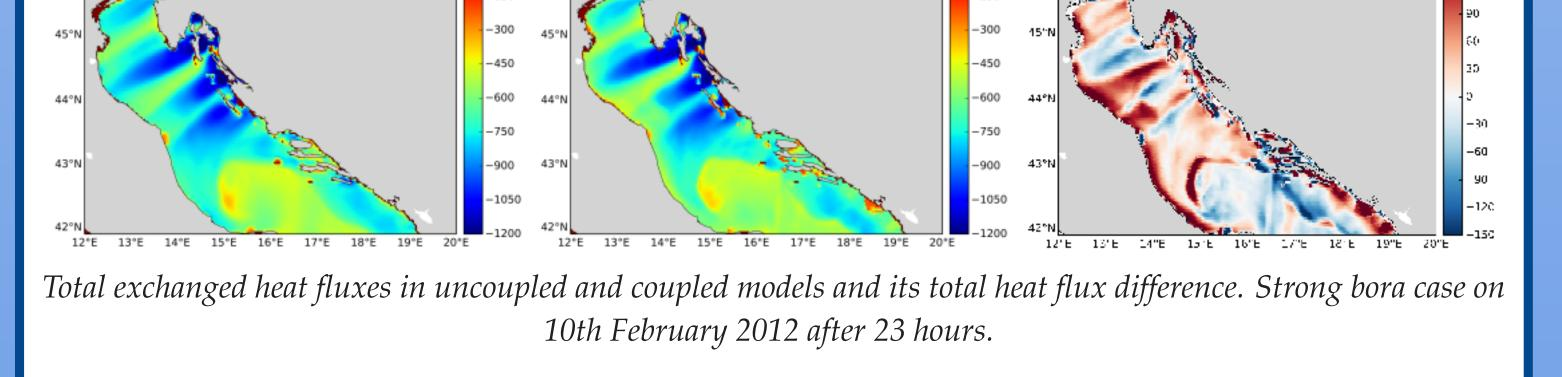
Snow reservoir [kg/m^2] on 17. dec. 2010 at 12 UTC (analysis) no snow analysis

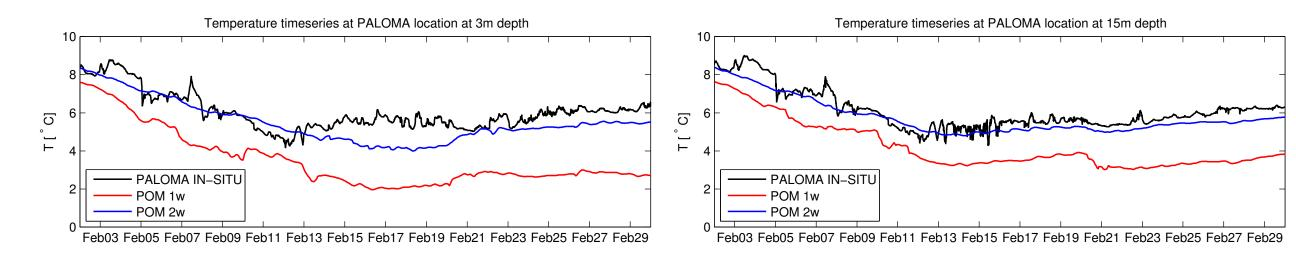


Snow cover in the experiment (left) and in reference (right).

Snow cover at 17. dec. 2010 at 12:00 UTC Land SAF 15minute product (internal)

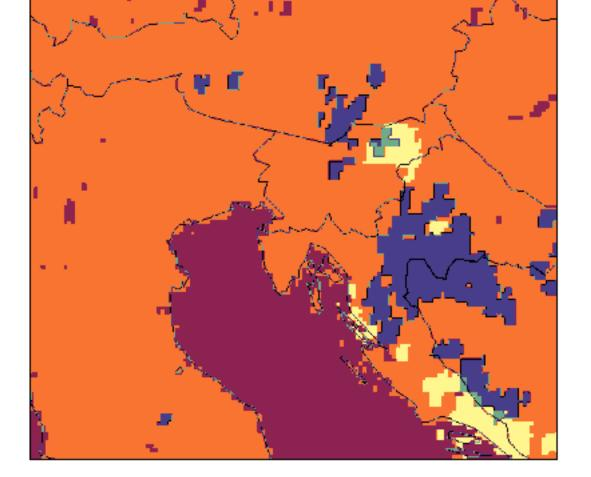




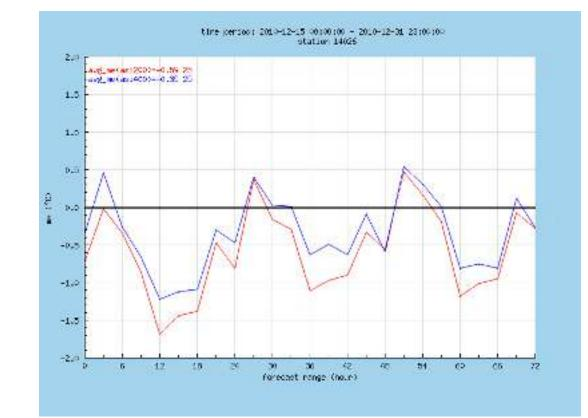


Sea temperature at depth of 3 m (top) and 15 m (bottom) at Paloma buoy in February 2012: in-situ data, uncoupled (1w) and coupled (2w) ADRIPOM model output. Paloma data courtesy of CNR-ISMAR Trieste, Italy.

M. Ličer et al., Ocean Science, 2015 in review



Snow data from LSAF 15 min snow cover product, yellow - snowfree, blue - snow cover, others - sea/lake or obstructed by clouds.



Improvement of temperature bias at 2 m for station in Maribor (EXP in blue, REF in red).